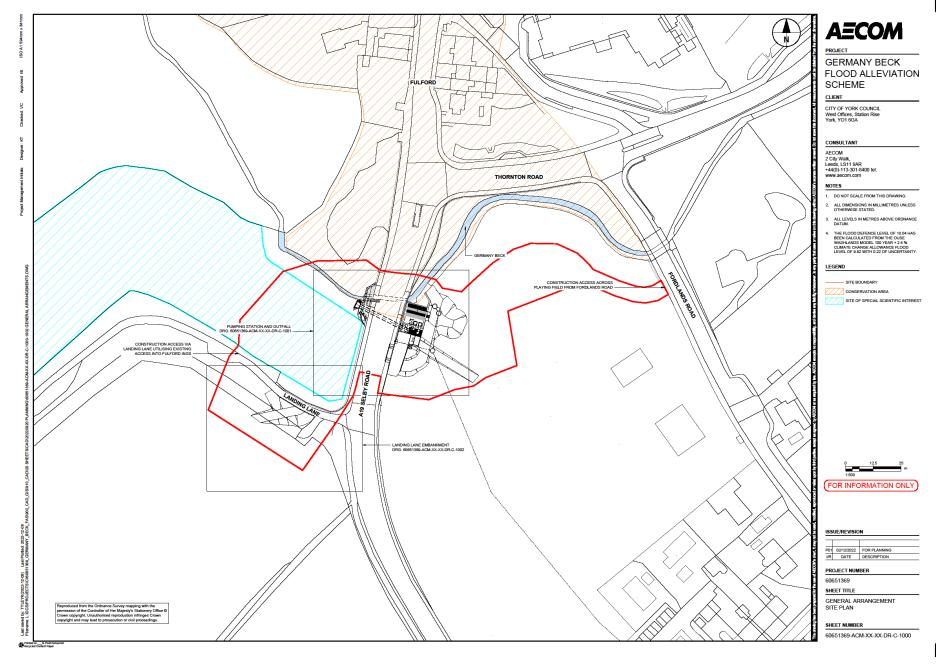


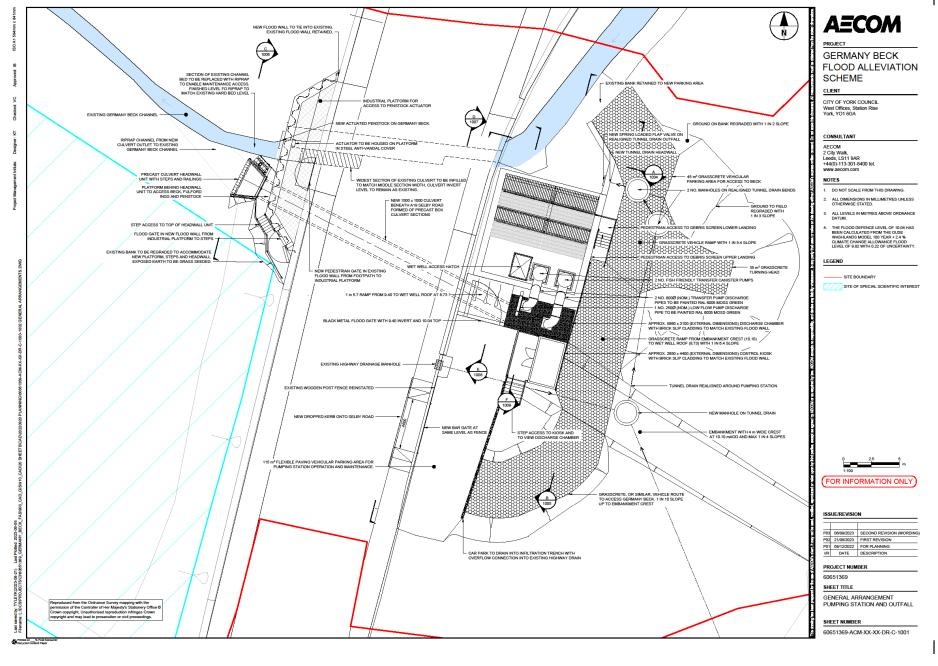
Planning B Committee

23/00283/FUL

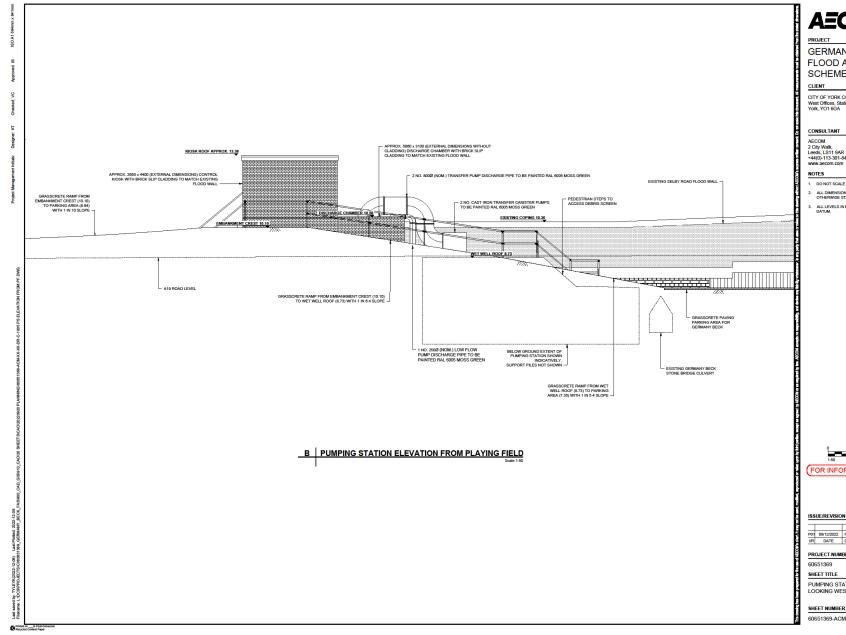
Fulford Flood Alleviation Scheme Fulford Ings and Playing Fields



General site arrangement



Pumping station elevations from East (playing field)



GERMANY BECK FLOOD ALLEVIATION SCHEME

CITY OF YORK COUNCIL West Offices, Station Rise York, YO1 6GA

CONSULTANT

AECOM 2 City Walk, Leeds, LS11 9AR +44(0)-113-301-8400 tel. www.aecom.com

- . ALL LEVELS IN METRES ABOVE ORDNANCE DATUM.



1	P01	08/12/2022	FOR PLANNING
1			
1			

PROJECT NUMBER

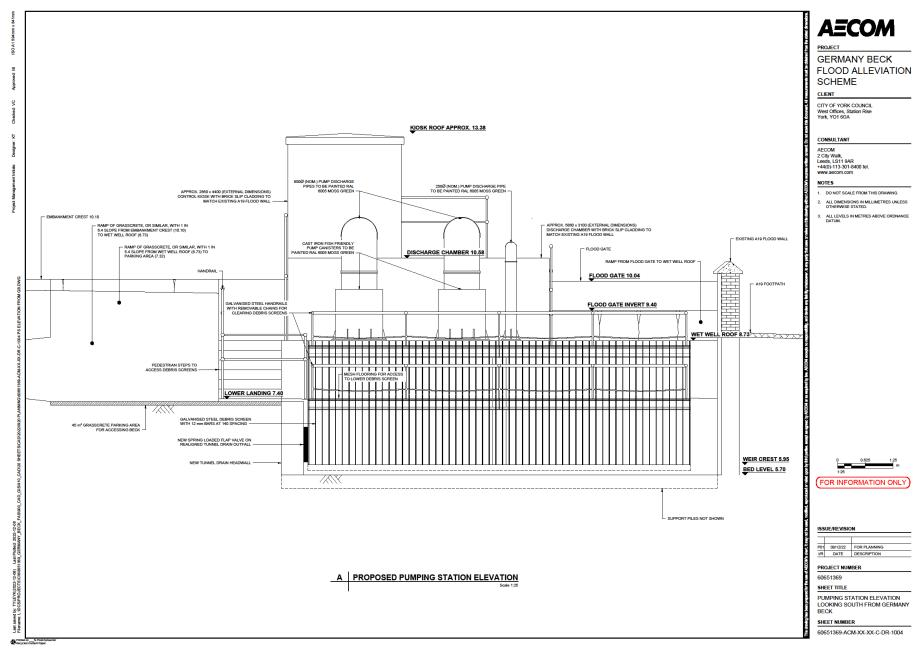
60651369

SHEET TITLE

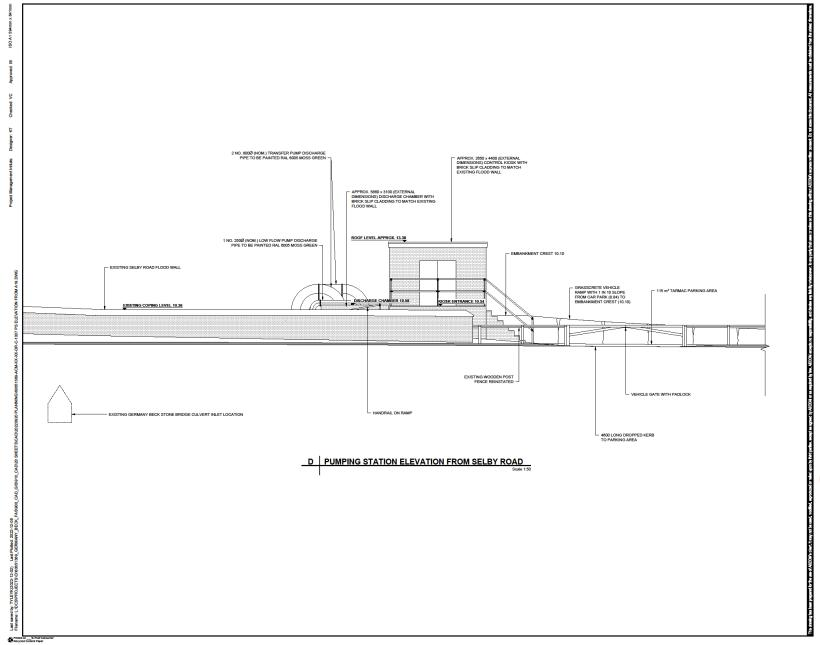
PUMPING STATION ELEVATION LOOKING WEST FROM PLAYING FIELD

SHEET NUMBER

Pumping station North elevations



Pumping station elevation From Main Street



PROJECT

GERMANY BECK FLOOD ALLEVIATION SCHEME

CLIENT


CITY OF YORK COUNCIL West Offices, Station Rise York, YO1 6GA

CONSULTANT

AECOM 2 City Walk, Leeds, LS11 9AR +44(0)-113-301-8400 tel.

NOTES

- . DO NOT SCALE FROM THIS DRAWING
- ALL DIMENSIONS IN MILLIMETRES UNLE OTHERWISE STATED.
- ALL LEVELS IN METRES ABOVE ORDNANG DATUM.



ISSUE/REVISION

п			
ŧ	P01	08/12/2022	FOR PLANNING
Н	VR	DATE	DESCRIPTION

PROJECT NUMBER

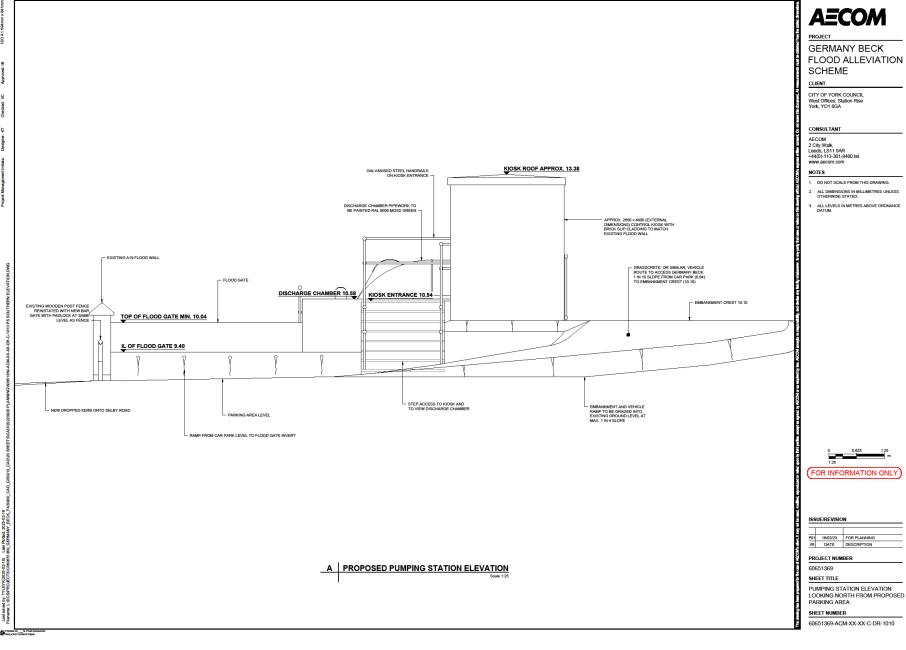
60651369

SHEET TITLE

PUMPING STATION ELEVATION LOOKING EAST FROM SELBY RO

SHEET NUMBER

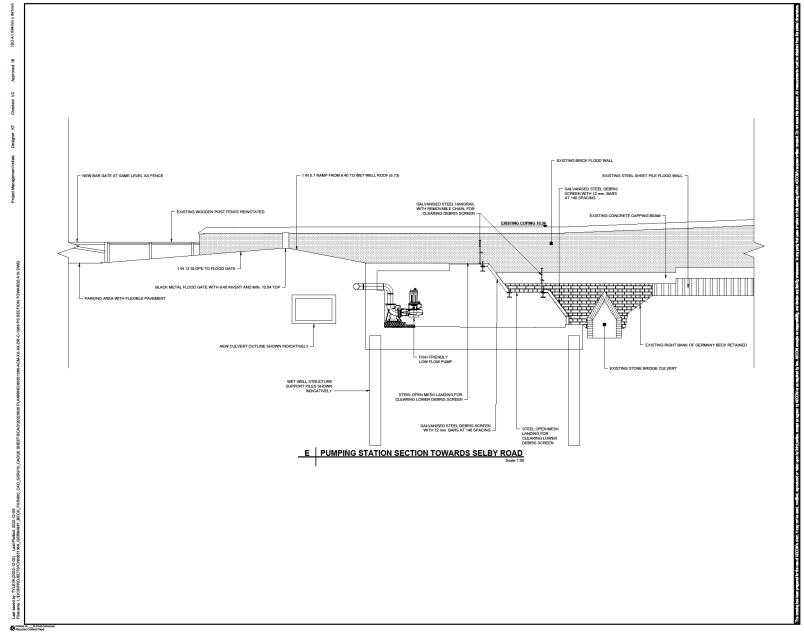
Pumping station South elevation



FLOOD ALLEVIATION



Pumping Station section towards Main Street



AECOM

PROJECT

GERMANY BECK
FLOOD ALLEVIATION
SCHEME

CLIENT

CITY OF YORK COUNCIL West Offices, Station Rise York, YO1 6GA

CONSULTANT

AECOM 2 City Walk, Leeds, LS11 9AR +44(0)-113-301-8400 tel. www.aecom.com

NOTES

- 1. DO NOT SCALE FROM THIS DRAWIN
- 2. ALL DIMENSIONS IN MILLIMETRES
- ALL LEVELS IN METRES ABOVE ORDNANCE DATUM.



FOR INFORMATION ONLY

ISSUE/REVISION

П.			
Ħ	P01	08/12/2022	FOR PLANNING
H	VR	DATE	DESCRIPTION

PROJECT NUMBER

60651369

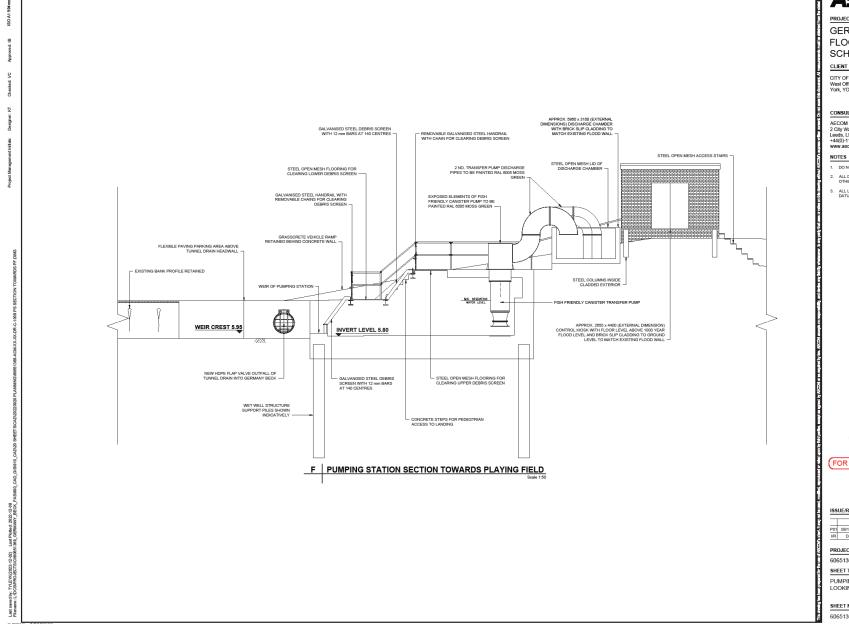
0001309

SHEET TITLE

PUMPING STATION SECTION F LOOKING WEST TOWARDS SELBY ROAD

CUCCT MIMDED

Pumping station section towards playing field



AECOM

GERMANY BECK FLOOD ALLEVIATION SCHEME

CITY OF YORK COUNCIL West Offices, Station Rise York, YO1 6GA

AECOM 2 City Walk, Leeds, LS11 9AR +44(0)-113-301-8400 tel.

- . DO NOT SCALE FROM THIS DRAWING.
- 2. ALL DIMENSIONS IN MILLIMETRES UNLESS
- ALL LEVELS IN METRES ABOVE ORDNANCE DATUM.



ISSUE/REVISION

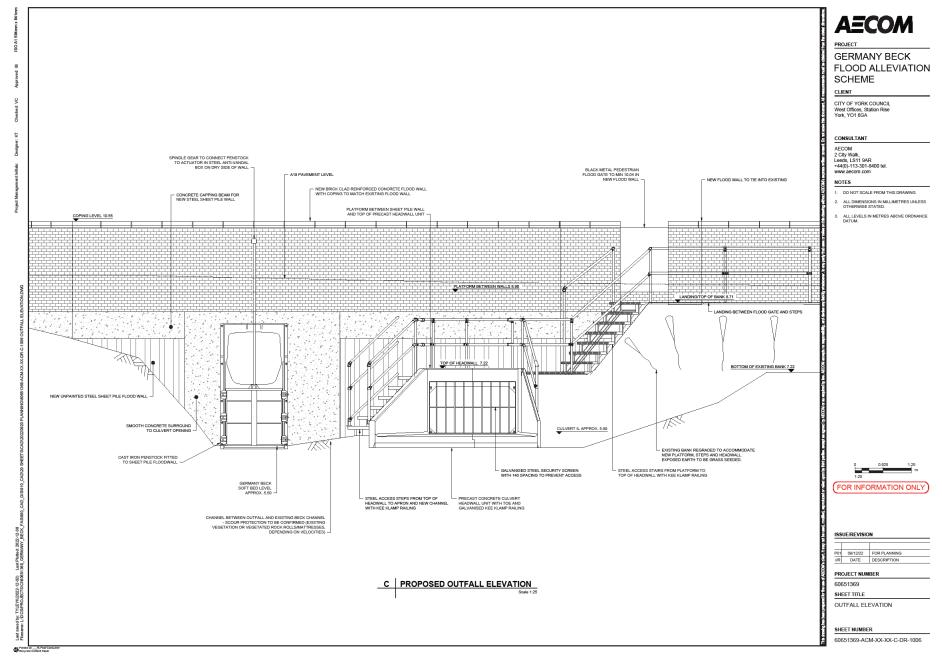
1 -		
P01	08/12/2022	FOR PLANNING
VR	DATE	DESCRIPTION

60651369

PUMPING STATION SECTION F LOOKING EAST TOWARDS FIELD

SHEET NUMBER

Outfall elevation (west side of Main Street)





Landing Lane embankment

